

Environmental Health for Umatilla & Morrow

200 SE 3rd St., Pendleton, OR 97801 Office: 541-278-6394 Fax: 541-278-5433

www.ucohealth.net E-Mail - Health@umatillacounty.net





Serving Umatilla and Morrow Counties

Site Evaluation

\$780.00 each lot Number of Lots: Design Capacity: 1,000 gallons per day or less \$780.00 1,001 - 1,500 gallons per day \$956.00 1,501 - 2,000 gallons per day \$1,032.00 2,001 - 2,500 gallons per day \$1,032.00 2,001 - 2,500 gallons per day \$1,208.00 Map to Your Property Draw your map on an 8.5 x 11 sheet of white paper. Include written directions to your property on the application page. If you have a large parcel, please also show how to find the disposal field area. Tax Lot Map Available from your local County Assessor's or Planning Department's office. Site Development Plan Show test pit locations, existing structures, proposed structures, future structures, property lines, easements, existing and proposed wells, etc. Notice Authorizing Representative This must be filled out, if the property owner is not submitting the application.	Completed Application Form and Fee				
Number of Lots: 1,000 gallons per day or less \$780.00 1,001 - 1,500 gallons per day \$956.00 1,501 - 2,000 gallons per day \$1,032.00 2,001 - 2,500 gallons per day \$1,208.00 Map to Your Property Draw your map on an 8.5 x 11 sheet of white paper. Include written directions to your property on the application page. If you have a large parcel, please also show how to find the disposal field area. Tax Lot Map Available from your local County Assessor's or Planning Department's office. Site Development Plan Show test pit locations, existing structures, proposed structures, future structures, property lines, easements, existing and proposed wells, etc. Notice Authorizing Representative	Single Family Dwelling	Commercial System			
Number of Lots: 1,000 gallons per day or less \$780.00 1,001 - 1,500 gallons per day \$956.00 1,501 - 2,000 gallons per day \$1,032.00 2,001 - 2,500 gallons per day \$1,208.00 Map to Your Property Draw your map on an 8.5 x 11 sheet of white paper. Include written directions to your property on the application page. If you have a large parcel, please also show how to find the disposal field area. Tax Lot Map Available from your local County Assessor's or Planning Department's office. Site Development Plan Show test pit locations, existing structures, proposed structures, future structures, property lines, easements, existing and proposed wells, etc. Notice Authorizing Representative					
Number of Lots:	\$780.00 each lot	Design Capacity:			
1,501 – 2,000 gallons per day \$1,032.00 2,001 – 2,500 gallons per day \$1,208.00 Map to Your Property Draw your map on an 8.5 x 11 sheet of white paper. Include written directions to your property on the application page. If you have a large parcel, please also show how to find the disposal field area. Tax Lot Map Available from your local County Assessor's or Planning Department's office. Site Development Plan Show test pit locations, existing structures, proposed structures, future structures, property lines, easements, existing and proposed wells, etc. Notice Authorizing Representative	· ·	1,000 gallons per day or less \$780.00			
Draw your map on an 8.5 x 11 sheet of white paper. Include written directions to your property on the application page. If you have a large parcel, please also show how to find the disposal field area. Tax Lot Map Available from your local County Assessor's or Planning Department's office. Site Development Plan Show test pit locations, existing structures, proposed structures, future structures, property lines, easements, existing and proposed wells, etc. Notice Authorizing Representative	Number of Lots:	1,001 – 1,500 gallons per day \$956.00			
Map to Your Property Draw your map on an 8.5 x 11 sheet of white paper. Include written directions to your property on the application page. If you have a large parcel, please also show how to find the disposal field area. Tax Lot Map Available from your local County Assessor's or Planning Department's office. Site Development Plan Show test pit locations, existing structures, proposed structures, future structures, property lines, easements, existing and proposed wells, etc. Notice Authorizing Representative		1,501 – 2,000 gallons per day \$1,032.00			
Draw your map on an 8.5 x 11 sheet of white paper. Include written directions to your property on the application page. If you have a large parcel, please also show how to find the disposal field area. Tax Lot Map Available from your local County Assessor's or Planning Department's office. Site Development Plan Show test pit locations, existing structures, proposed structures, future structures, property lines, easements, existing and proposed wells, etc. Notice Authorizing Representative		2,001 – 2,500 gallons per day \$1,208.00			
Available from your local County Assessor's or Planning Department's office. Site Development Plan Show test pit locations, existing structures, proposed structures, future structures, property lines, easements, existing and proposed wells, etc. Notice Authorizing Representative	Draw your map on an 8.5 x 11 sheet of white paper. Include written directions to your property on the application page. If you have a large parcel, please also show how to				
Site Development Plan Show test pit locations, existing structures, proposed structures, future structures, property lines, easements, existing and proposed wells, etc. Notice Authorizing Representative	Tax Lot Map				
Show test pit locations, existing structures, proposed structures, future structures, property lines, easements, existing and proposed wells, etc. Notice Authorizing Representative	Available from your local County Assessor's or Planning Department's office.				
property lines, easements, existing and proposed wells, etc. Notice Authorizing Representative	Site Development Plan				
Notice Authorizing Representative	Show test pit locations, existing structures, proposed structures, future structures,				
• •	property lines, easements, existing and proposed wells, etc.				
This must be filled out, if the property owner is not submitting the application.	Notice Authorizing Representative				
	This must be filled out, if the property owner is not submitting the application.				

Please note that <u>2 test pits are required</u> for each lot evaluation. These pits must be dug to the standards found on the test pit instruction page, included with this packet.

Office Use Only Date Received:	Amount Paid:	Receipt:
Initial:		



Environmental Health for Umatilla & Morrow

200 SE 3rd St., Pendleton, OR 97801 Office: 541-278-6394 Fax: 541-278-5433

www.ucohealth.net E-Mail - Health@umatillacounty.net





Serving Umatilla and Morrow Counties

Application for Onsite Sewage Treatment System

E-Mail Address City Zip Code County Acreage/Lot size			
E-Mail Address City Zip Code			
City Zip Code			
·			
·			
·			
County Acreage/Lot size			
Subdivision Name Lot Block			
ormaon`			
Water Supply:			
Public Private			
System Name:			
ormaon`			
Authorization Notice for:			
Connection to an existing system not in use			
The addition of one more more bedrooms Personal Hardship Temporary Housing Replacing a mobile home or house with another			
		mobile home or house	
		Other (Please specify):	



Environmental Health for Umatilla & Morrow

200 SE 3rd St., Pendleton, OR 97801 Office: 541-278-6394 Fax: 541-278-5433

www.ucohealth.net E-Mail - Health@umatillacounty.net



Serving Umatilla and Morrow Counties

Test Pit Preparation for Onsite Sewage Evaluations

When do you need a "Test Pit?"

When you apply for a permit to construct an onsite sewage disposal system, a Umatilla County inspector will have to visit the proposed construction site. A *test pit* allows the inspector to test and examine the soil and soil layers and will help determine if it is appropriate to proceed with construction. This process is often referred to as a "site evaluation." A "Site Evaluation" requires 2 test pits at least 75 feet apart, in the area where the drainfield is to be installed.

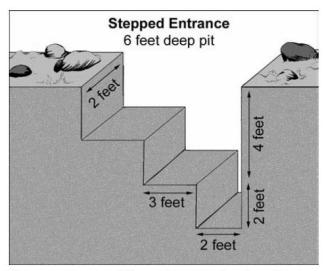
Preparing the test pit

To provide for pit stabilization and safe access, standard test pits for site evaluations must be prepared in the following manner:

- The bottom of the pit shall be at least 2 feet wide and 4 feet long.
- The depth shall be at least 4.5 feet and shall not exceed 5 feet.
- In some instance, pits need only be excavated to the layer of hard rock or to the water table if that layer is less than 5 feet.

6 Foot test pits

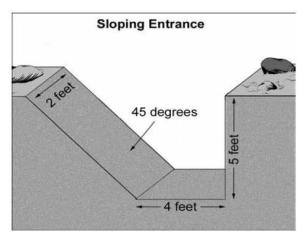
Only if requested by the inspector, test pits may need to be excavated to a depth of 6 feet as shown in the figure below:



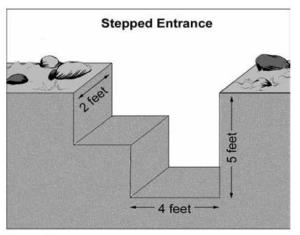
The entrance to a 6-foot test pit may be sloped or stepped as soil conditions warrant.

Providing Access to the Standard Test Pits

For easy access, one end of the test pit shall be either:

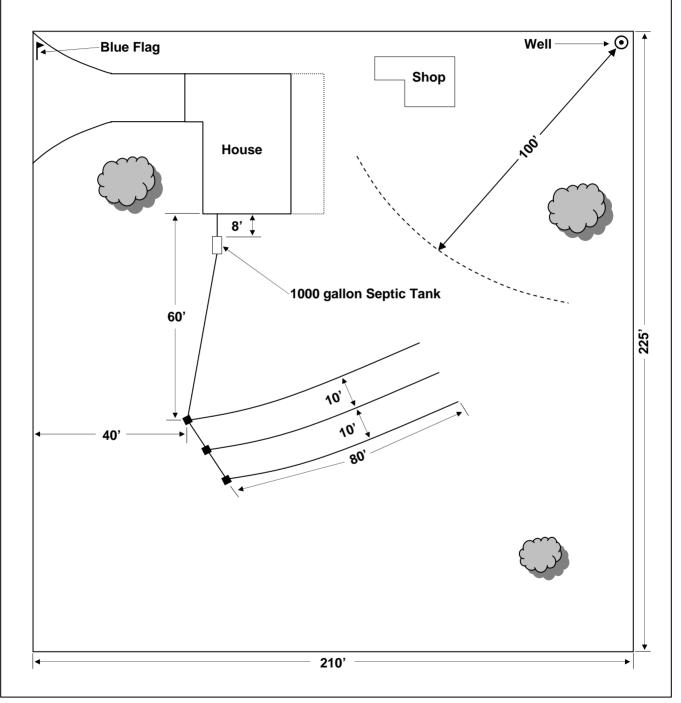


Sloped at approximately 45 degrees or less if the soils are dry or loose



Stepped when soils are wet

DETAILED SITE PLAN



Example



Environmental Health for Umatilla & Morrow

200 SE 3rd St., Pendleton, OR 97801 Office: 541-278-6394 Fax: 541-278-5433

www.ucohealth.net E-Mail - Health@umatillacounty.net



Serving Umatilla and Morrow Counties

Site Plan for Proposed Septic

Site Address:	City:
Please include locations for any Test Pits, existing swells, etc.	tructures, future structures, property lines, easements, existing and proposed
W E	
3	



Environmental Health for Umatilla & Morrow

200 SE 3rd St., Pendleton, OR 97801 Office: 541-278-6394 Fax: 541-278-5433 www.ucohealth.net E-Mail - Health@umatillacounty.net



Serving Umatilla and Morrow Counties

NOTICE AUTHORIZING REPRESENTATIVE

I,	, have authorized	
(Property Owner/F	Print Name)	
(Authorized Representative/Print Name)	to act as my agent in performing the activities n	ecessary to
	her onsite wastewater treatment program service: d in accordance with OAR chapter 340, division o responsibility.	
PROPERTY IDENTIFICATIO	ON:	
	(Property Address or Street Name)	_
And described in the records of Umatil	lla or Morrow County (circle one) as:	
Township Range Section	1 Map ID	_ Tax Lot #(s)
Township Range Section	1 Map ID	_ Tax Lot #(s)
PROPERTY OWNER:		
Printed Name:		
Signature:	Date:	
Address:	Phone:	
City, State, Zip:	Fax:	
Email Address:		
AUTHORIZED REPRESENTA	ATIVE:	
Printed Name:		
Signature:	Date:	
Address:	Phone:	
City, State, Zip:	Fax:	
Email Address:		